

India Meteorological Department (Ministry of Earth Sciences)

BULLETIN NUMBER: 11 (AS/02/2021)

TIME OF ISSUE:2315 HOURS IST DATED: 01.10.2021

FROM: INDIA METEOROLOGICAL DEPARTMENT (FAX NO. 24643965/24699216/24623220)

TO: CONTROL ROOM, NDM, MINISTRY OF HOME AFFAIRS (FAX.NO. 23093750)

CONTROL ROOM NDMA (FAX.NO. 26701729)

CABINET SECRETARIAT (FAX.NO.23012284, 23018638)

PS TO HON'BLE MINISTER FOR S & T AND EARTH SCIENCES (FAX NO.23316745)

SECRETARY, MOES, (FAX NO. 24629777)

H.Q. (INTEGRATED DEFENCE STAFF AND CDS) (FAX NO. 23005137/23005147)

DIRECTOR GENERAL, DOORDARSHAN (23385843)

DIRECTOR GENERAL, AIR (23421105, 23421219)

PIB MOES (FAX NO. 23389042)

UNI (FAX NO. 23355841)

D.G. NATIONAL DISASTER RESPONSE FORCE (NDRF) (FAX NO. 26105912, 2436 3260)

DIRECTOR, PUNCTUALITY, INDIAN RAILWAYS (FAX NO. 23388503)

CHIEF SECRETARY, MAHARASHTRA (FAX NO 022-22028594)

CHIEF SECRETARY, GUJARAT (FAX NO 079-23250305)

CHIEF SECRETARY, DAMAN, DIU, DADRA & NAGAR HAVELI (FAX NO 0260-2230775)

CHIEF SECRETARY, GOA (FAX NO 0832-2415201)

CHIEF SECRETARY, KARNATAKA (FAX NO 080-22258913)

CHIEF SECRETARY, KERALA (FAX NO 0471-2327176)

ADMINISTRATOR, LAKSHADWEEP (FAX NO 0260-2230775)

Sub: Severe Cyclonic Storm 'Shaheen' over northwest & adjoining northeast Arabian Sea

The Severe Cyclonic Storm 'Shaheen' over northwest & adjoining northeast Arabian Sea moved west-northwestwards with a speed of about 14 kmph, during past 6 hours, lay centred at 2030 hrs IST of today, the 01st October, 2021, near latitude 23.6°N and longitude 63.4°E, about 600 km west-northwest of Devbhoomi Dwarka (Gujarat), 340 km east-southeast of Chabahar Port (Iran) and 510 km east-southeast of Muscat (Oman).

It is very likely to intensify further during the next 12 hours and move west-northwestwards skirting Makran coast during next 36 hours. Thereafter it is likely to recurve west-southwestwards, move towards Oman coast across Gulf of Oman and weaken gradually. It is likely to cross Oman coast between Long.56°E & 58°E, during early hours of 4th October 2021, as a Cyclonic Storm.

The system is moving away from the Indian coast.

Forecast track and intensity are given in the following table:

Date/Time(IST)	Position	Maximum sustained surface	Category of cyclonic
	(Lat. ⁰N/ long. ºE)	wind speed (Kmph)	disturbance
01.10.21/2030	23.6/63.4	100-110 gusting to 120	Severe Cyclonic Storm
01.10.21/2330	23.8/63.1	105-115 gusting to 125	Severe Cyclonic Storm
02.10.21/0530	23.9/62.4	110-120 gusting to 130	Severe Cyclonic Storm
02.10.21/1130	24.1/61.7	110-120 gusting to 130	Severe Cyclonic Storm
02.10.21/1730	24.3/61.0	110-120 gusting to 130	Severe Cyclonic Storm
03.10.21/0530	24.4/59.6	95-105 gusting to 115	Severe Cyclonic Storm
03.10.21/1730	24.2/58.2	80-90 gusting to 100	Cyclonic Storm
04.10.21/0530	23.8/57.0	50-60 gusting to 70	Deep Depression
04.10.21/1730	23.4/56.1	50-60 gusting to 70	Well Marked Low

Warnings:

(i) Wind warning

- Gale wind speed reaching 100-110 kmph gusting to 120 kmph likely to prevail over northwest & adjoining northeast Arabian Sea during next 6 hours. It would gradually increase becoming 110 120 Kmph gusting to 130 Kmph over northwest Arabian Sea and adjoining Pakistan-Makran coasts from early hours of tomorrow till late night. It will gradually reduce becoming 90-100 Kmph gusting to 110 Kmph over northwest Arabian Sea and adjoining Gulf of Oman from 3rd forenoon and further reduce becoming 80-90 Kmph gusting to 100 Kmph from 4th October early morning and further reduce thereafter.
- Gale wind speed reaching 70-80 kmph gusting to 90 kmph likely to prevail over northeast Arabian Sea during next 24 hours. It would gradually reduce thereafter.

(ii) Sea condition

 Sea condition will be high to very high over northwest & adjoining northeast Arabian Sea during next 12 hours. It would become high to very high over north Arabian Sea & along and off Pakistan-Makran Coasts from tonight till morning of 03rd October. It would improve gradually becoming high over northwest Arabian Sea & adjoining Gulf of Oman from 3rd October evening.

(iii) Fishermen Warning

- Fishermen are advised not to venture into north & adjoining central Arabian Sea, along & off Pakistan-Makran coasts and Gulf of Oman till 4th October morning.
- Fishermen are also advised not to venture into northeast Arabian Sea along & off north Gujarat coast during next 06 hours.

(iv) EXPECTED IMPACT & ACTION SUGGESTED

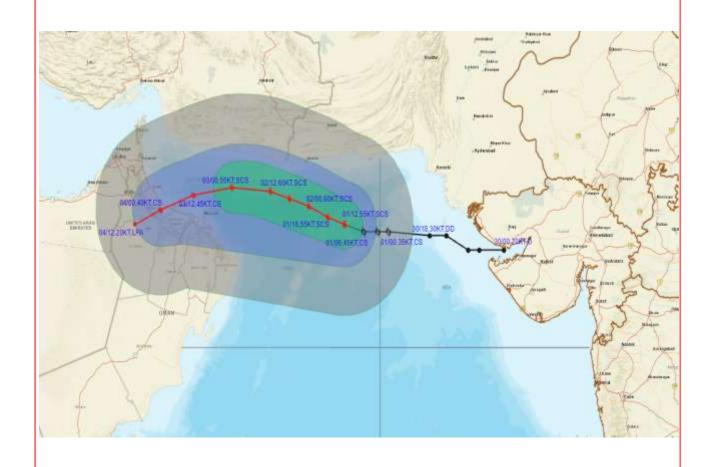
- As the system is moving away from the Indian coast, no further impact is likely over the Indian Mainland.
- However, Fishermen as well as Mariners are advised to avoid the Sea areas specified above.

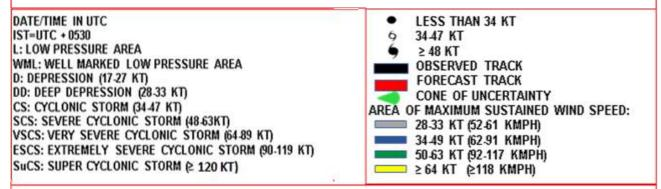
The next bulletin will be issued at 0230 hrs IST of 2nd October, 2021.

(D. R. Pattanaik) Scientist-F, RSMC, New Delhi



OBSERVED AND FORECAST TRACK ALONGWITH QUADRANT WIND DISTRIBUTION OF SEVERE CYCLONIC STORM "SHAHEEN" OVER NORTHWEST & ADJOINING NORTHEAST ARABIAN SEA BASED ON 1200 UTC OF 1ST OCTOBER, 2021

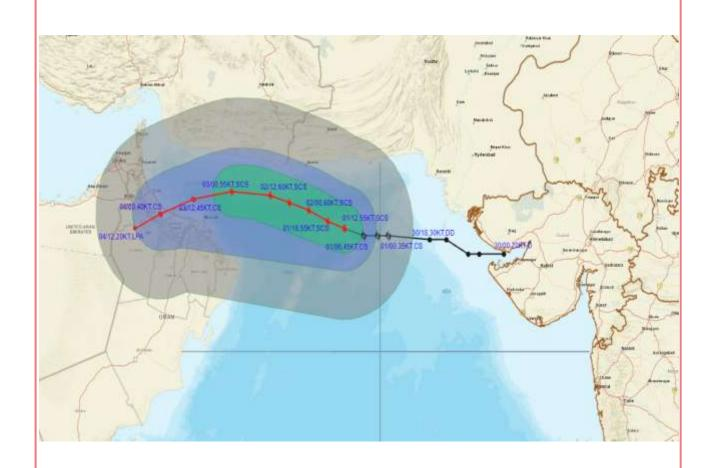




IMPACT OVER THE SEA				
MSW (knot/kmph)	Impact	Action		
28-33 (52-61)	Very rough seas	Total suspension of fishing operations		
34-49 (62-91)	High to very high seas	Total suspension of fishing operations		
50-63 (92-117)	Very high seas	Total suspension of fishing operations		
≥ 64 (≥118)	Phenomenal	Total suspension of fishing operations		



OBSERVED AND FORECAST TRACK ALONGWITH QUADRANT WIND DISTRIBUTION OF SEVERE CYCLONIC STORM "SHAHEEN" OVER NORTHWEST & ADJOINING NORTHEAST ARABIAN SEA BASED ON 1200 UTC OF 1ST **OCTOBER, 2021**



DATE/TIME IN UTC IST=UTC + 0530

L: LOW PRESSURE AREA

WML: WELL MARKED LOW PRESSURE AREA

D: DEPRESSION (17-27 KT)

DD: DEEP DEPRESSION (28-33 KT) CS: CYCLONIC STORM (34.47 KT) SCS: SEVERE CYCLONIC STORM (48.63KT)

VSCS: VERY SEVERE CYCLONIC STORM (64-89 KT)

ESCS: EXTREMELY SEVERE CYCLONIC STORM (90-119 KT)

SuCS: SUPER CYCLONIC STORM @ 120 KT)

LESS THAN 34 KT

34-47 KT ≥ 48 KT

OBSERVED TRACK

FORECAST TRACK CONE OF UNCERTAINTY

AREA OF MAXIMUM SUSTAINED WIND SPEED:

28-33 KT (52-61 KMPH) 34-49 KT (62-91 KMPH)

50.63 KT (92.117 KMPH)

≥ 64 KT (≥118 KMPH)

IMPACT OVER THE SEA			
MSW (knot/kmph)	Impact	Action	
28-33 (52-61)	Very rough seas	Total suspension of fishing operations	
34-49 (62-91)	High to very high seas	Total suspension of fishing operations	
50-63 (92-117)	Very high seas	Total suspension of fishing operations	
> 64 (>118)	Phenomenal	Total suspension of fishing operations	

SAT : INSAT-3D IMG IMG_TIR1_TEMP 10.8 um 01-10-2021/(1630 to 1656) GMT 01-10-2021/(2200 to 2226) IST



